### **Original Article**

# Diversity of indigenous fish species in *Konoskhaihaor*, Northeast Bangladesh

Mohammed Mahbub Iqbal\*, Mehedi Hasan Kanon, Mohammad Amzad Hossain, Abul Hossain, Shamima Nasren, Md. Jahidul Islam, Md. Arifur Rahman

Department of Fish Biology and Genetics, Sylhet Agricultural University (MMI, MHK, MAH, SN, MAR), Sylhet-3100, Bangladesh; Department of Marine Science and Fisheries, Noakhali Science and Technology University (AH), Noakhali, Bangladesh; Department of Aquatic Resource Management, Sylhet Agricultural University (MJI), Sylhet-3100, Bangladesh

(Article history: Received: October 22, 2015; Revised: December 25, 2015)

#### Abstract

The present study was executed to assess the indigenous fish assemblage of *Konoskhaihaor* for 9 months from May 2014 to January 2015. The *Konoskhaihaor* area covers 104.50 acres of land containing 6 small to large beels. In the monsoon the haor remains under water. A total of 37 fish species belonging to 7 orders including prawns were identified. Among the 37 species 5 were vulnerable, 7 endangered, 1 critically endangered, 3 exotic, 20 not threatened and 1 not evaluated according to IUCN, Bangladesh, 2000. The Shannon-Weaver diversity index was found highest (3.12) in June and lowest (2.9) in January. Margalef richness index was found highest (3.02) in July and lowest (2.70) in December. On the other hand, Pielou's evenness index was lowest (0.82) in three successive months i.e., in October, November and January and highest (0.88) in April. The fish species of *Konoskhaihaor* found to be evenly distributed. Simpson dominance index were found to be highest (0.94) in April and lowest (0.91) in January. The diversity indices only evenness index was found to be significant (<0.05) among the months. It revealed from the survey that 8 indigenous species which were previously available but not found for 3 to 12 years in the study area. As 5 vulnerable, 7 endangered and 1 critically endangered fish species were available in the study area that is why it is needed to be conserved these species *in situ* to keep for the use of future generation. **Key words:** *Konoskhaihaor*, indigenous fish species, biodiversity, northeast Bangladesh

To cite this article: IQBAL, M.M., KANON, M.H., HOSSAIN, M.A., HOSSAIN, A., NASREN, S., ISLAM, M.J. AND RAHMAN, M.A., 2015. Diversity of indigenous fish species in *Konoskhaihaor*, Northeast Bangladesh. *Punjab Univ. J. Zool.*, **30**(2): 73-79.

### INTRODUCTION

Bangladesh is the fourth largest producer of inland fisheries in the world, after China, Myanmar and India (FAO, 2014). According to (DoF, 2014) total fish production in Bangladesh was 34.10 Lakh metric tons. Fish is an excellent source of protein and an important item in the diet of the people of Bangladesh (Pearson and Musummuddin, 1968). Fish muscles are as an easily digestible, rich source of animal protein (Khan *et al.*, 2013, Islam, 2001) and contain low carbohydrates (Lagler *et al.*, 1976).

Fishes are considered as good resources to poor and low income groups in terms of nutrition and economics (Hossain *et al.,* 2015). Extensive use of chemicals, fertilizers and insecticides have been ruining natural

\*Corresponding author: mmiqbal5@yahoo.com

breeding and feeding grounds, exploitation of wild brood fishes are major causes of decreasing fish availability (Azher *et al.*, 2007; Ahmed *et. al.*, 2004). Among 260 freshwater fish species 56 species are critically endangered, endangered or vulnerable (IUCN, 2000). A haor is a wetland ecosystem with a bowl or saucer shaped shallow depression (Alam, 2004; Bioecological Zones of Bangladesh, 2002; Bennett *et al.*, 2007) and constitutes size from a few to several thousand hectares (Bio-ecological Zones of Bangladesh, 2002; Alam and Hossain, 2007).

The Konoskhaihaor area of approximately 104.50 acres is located at Dowarabazar upazilla in Sunamgonj district and surrounded by about 7 villages named Tengratila, Ajobpur, Shantipur, Buzhna, Nondigaon, Kadamtoli and Nurpur under the

Copyright 2015, Dept. Zool., P.U., Lahore, Pakistan

<sup>24-</sup>PUJZ-51056201/15/0073-0079

Surma union. The *Konoskhaihaor* is connected to Surma river by Khasiamarariver and some other canals. The Surma and Khasiamara river are the main source of water in the haor (Government land office, 2002).

### MATERIALS AND METHODS

### Study area

The research was accomplished in Dowarabazar upazila, under Sunamganj district, Sylhet, Bangladesh. It is located at 25.0500°N and 91.5667°E. The total area 281.4 km<sup>2</sup> and bounded by Meghalaya State of India and boarder on the north, and Chattak upazilla on the south and east, Sunamgonj district on the west. Its main rivers are Surma, Jadukata *etc.* 

### Sampling

Frequent field visits (2-3 times in a month) were made during the time of study period. Data collection program was done at fishing grounds and fish landing centers in respect of the types and amount of indigenous fish species harvested at each field visit and types of fishing gears used to catch them in the *Konoskhaihaor*. During the field survey, different areas of the haor, harvesting spots and few market spots were visited to delineate the veritable population configuration.

#### **Diversity analysis**

In the present study, diversity of fish species were evaluated by dint of Shannon-Weaver index (H') (Shannon and Weaver, 1949), species richness by Margalef index (d) (Margalef, 1968), evenness by Pielou's index (J') (Pielou, 1966), and dominance by Simpson index.

### Shannon-Weaver diversity index (H')

### *H*' = - *Sum*[*pi* x log (*pi*)]

Where,

- H' = Shannon-Weaver index,
- Pi = ni/N,
- ni = no. of individuals of a species,
- N = Total number of individuals,

### Margalef species richness (d)

Where,

- S = Total species,
- N = Total individuals,

$$(J') = \frac{H(s)}{H(max)}$$

Where,

- H (s) = the Shannon-Weaver information function,
- H (max.) = the theoretical maximum value for H(s) if all species in the sample were equally abundant,

#### Simpson dominance index (c)

$$\mathbf{C} = \sum_{i=1}^{s} (ni/N)^2$$

Where,

- n<sub>i</sub> = number of individuals in the 'each' species,
- N = total number of individuals,
- S = total number of species,

### Statistical analysis

A one way analysis of variance (ANOVA) in SPSS was used to test the significant difference in diversity indices among the months. For ANOVA test SPSS software V15.0 (Statistical Package for Social Sciences) was used. All the multivariate analyses were performed by the software PRIMER V6 (Plymouth Routines Multivariate Ecological Research) (Clark and Warwick, 1994).

### **RESULTS AND DISCUSSIONS**

### Fish species assemblage in Konoskhaihaor

A total of 37 fish species have been recorded from the study site representing 7 orders.

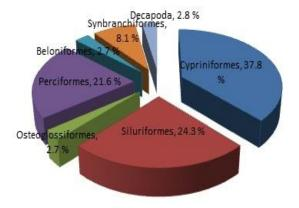


Figure 1: Order-based fish species diversity in *Konoskhalihaor*, Northeast Bangladesh

The dominant order in terms of species was Cypriniformes comprising 37.8% (with 14 species) of all the number of species recorded followed by Siluriformes constituting 24.3% (with 9 species), Perciformes 21.6% (with 8 species) and others contributed the rest (Fig.1). Based on the individuals caught, the most dominant species was *P. ticto*comprising 18.4% of the total catch followed by *O. cotio* and *P. sarana* (11.8%), *E. danricus* (4.63%), *G. giuris* (3.62%) and so on. Among the observed fishes, 35.14% species were threatened in Bangladesh according to IUCN, Bangladesh (2000).

### FISH SPECIES DIVERSITY INDICES Shannon-Weaver diversity index (H')

The Shannon-Weaver diversity index (*H*) oscillated from 2.9 (in January) to 3.12 (in June) showed in (Fig. 2) with mean value of  $(3.0\pm0.007)$ . No significant difference was observed among the seasons (*F*= 1.907; *P* = 0.228).

Table 1: Shannon-Weaver index (H') and pollution level given by Biligrami (1988).

Shannon- Winner Diversity index(H')	Pollution level	Values found (Range)	
3.0-4.5	Slight		
2.0-3.0	Light	2.9-3.12	
1.0-2.0	Moderate	2.9-3.12	
0.0-1.0	Heavy		

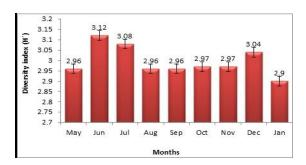
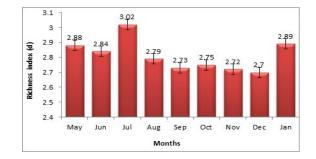


Figure 2: Shannon-wiener diversity index (H') in different months

### Margalef richness index (d)

The tiniest Margalef richness index was witnessed in December (2.7) and utmost in July (3.02) presented in (Fig. 3) with mean value of (2.81±0.10). Differences observed among the seasons were non-significant (F= 3.27; P = 0.110).



### Figure 3: Margalefspecies richness (d) in different months.

### Pielou's evenness index (J')

The peak mean evenness value (0.88) was encountered in June and bottommost (0.82) in October, November and January exhibited in (Fig. 4) with mean value of (0.84±0.02). Significant difference was observed among seasons (F= 5.88; P = 0.039).



# Figure 4: Pielou's evenness index (J') in different months

#### Simpson dominance index (c)

The uppermost mean dominance value (0.94) was observed in June and lowest (0.91) in January revealed in (Fig. 5) with mean value of (0.92 $\pm$ 0.009). Seasonal variations were negligible throughout the study period (*F*1.50; *P* = 0.296).

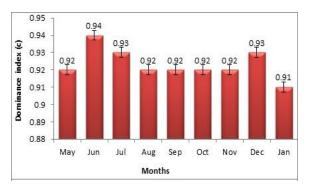


Figure 5: Simpson dominance index (c) in different months.

Fish species diversity richness of the *Konoskhaihaor*was very low except evenness and dominance. Belaluzzaman (1995) recorded 'H' as 1.017534-4.6494 from the *Bakkhali* river estuary, Cox's Bazar which support the present statement. The minimum Margalef's species richness value (5.536) was observed during summer while the maximum value (6.4) was found during winter which does not support the present findings. Islam (2005) recorded the Margalef's index ranging from 0.110 to 0.444 during the monsoon period in the Buriganga river estuary, which was less than the present study. Margalef's Index (Max) is dependent on sample size (Nair *et al.*, 1989).

The Margalef's Index may deviate from actual diversity value to some extent because it does not confound the evenness and species richness value properly (Nair et al., 1989). This may occur as a result of reduced water depth due to lack of rainfall, which disturbed fishermen to employ their fishing gears more effectively. Biligrami (1988) recommended better condition of water body for fish diversity when Shannon-Weaver diversity index ranged from 3.0-4.5. But in the present study diversity index was ranged from 2.90-3.12. That's mean the water body is light to slightly polluted. This may be due to domestic discharge, poor water quality and different insecticides and pesticides from the adjacent lands. So it is felt that, the condition of the water body is not good and needs to make rules and regulations for better management of the water body.

## Availability of threatened fishes in Konoskhaihaor

Fishermen of *Konoskhaihoar* mainly harvest fish throughout the year except February to April and rest three months fishing remain stop due to diminution of water level and the haor converted in the agricultural land.

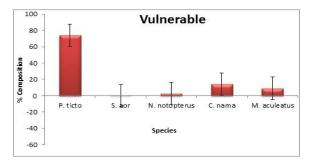
# Table II: Status and percentage of fish species found in the study area.

Status	No. of species	Percentages (%)
Vulnerable	5	13.51
Endangered	7	18.92
Critically Endangered	1	2.7
Exotic	3	8.11
Not Threatened	20	54.06
Not Evaluated	1	2.7
Total	37	100

A total of 13 threatened fish species including 5 vulnerable, 7 endangered and 1 critically endangered was recorded during the investigation period. Among the total encountered species, 13.5% were vulnerable, 18.9% endangered and 2.7% critically endangered (Table II).

### Biodiversity status of vulnerable fish species

Among vulnerable fish species in study area Tit punti (*P. ticto*) contributing highest percentage 18.4% (on the basis of total individuals encountered in the study area), Lambachanda (*C. nama*) 3.53%, Tara baim (*M. aculeatus*) 2.26% Foli (*N. notopterus*) 0.7% and Ayre (*S. aor*) 0.03% of the total biomass, showed in Fig.6.



### Figure 6: Vulnerable fish species composition of Konoskhaihaor, Northeast Bangladesh

# Biodiversity status of endangered fish species

Among endangered catfish species in study area Dhela (*O. cotio*) contributing highest percentage 11.8% (on the basis of total individuals encountered in the study area) followed by Darkina (*E. danricus*) 4.63%, Gonia (*L. gonius*) 3.09%, Rani (*B. dario*) 2.38%, Gozar (*C.marulius*) 1.61%, Shalbaim (*M.armatus*) 1.41% and Bata (*L. bata*) 0.07% of the total biomass found in the study area showed in Fig. 7.

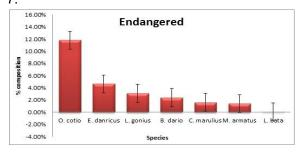


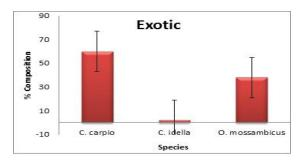
Figure 7: Endangered fish species composition of *Konoskhaihaor*, Northeast Bangladesh

# Biodiversity status of critically endangered fish species

Only one critically endangered fish species Sarpunti (*P. sarana*) which comprised 11.8% of the total biomass was recorded from the study area during the entire study period.

#### Biodiversity status of exotic fish species

Three exotic fish species namely Carpio (*C. carpio*) comprising 2.22% followed by Tilapia (*O. mossambicus*) 1.4% and Grass carp (*C. idella*) 0.07% of the total biomass was recorded from the study area during the entire study period (Fig. 8).



### Figure 8: Exotic fish species composition of Konoskhaihaor, Northeast Bangladesh

The non-available and less availability of some fish species indicates the alarming decline of the fish diversity in the study area. Among the exotic species Grass carp (C. idella), Tilapia (O. mossambicus) and Common carp (C. carpio) were highly available and most probably due to escape from adjacent culture areas during heavy flood and another source is enhanced fisheries government intervention. These species can pose serious threat to native fish species (Mukherjee et al., 2002) and need quick regional legislation in order to avoid potential negative impacts on native fish species. Similar conclusions were also made by several researchers (Rixon et al., 2005; Imteazzaman and Galib, 2013). However, the study area seemed to have less contamination by the exotic species than some other water bodies of Bangladesh as 9, 8, and 5 non-native fish species have been recorded in Chalanbeel, Haltibeel and Book bharabaor, respectively (Galib et. al., 2009: Imteazzaman and Galib, 2013; Mohsin and Hague, 2009). Alom et al. (2012) observed a total of 141 species under 35 families in Tanguarhaor. Among them C. barca. L. boggut, L. nandina are considered as extinct, 16 species critically endangered and 26

endangered. Warne (2005) encountered total of 107 different fish species, among them 32 species are nationally threatened from Hakalukihaor. About 16 species are endangered, 12 vulnerable and 4 are critically endangered based on (IUCN, 2000). The present findings are not in agreement with the observation of (Warne, 2005 and Alom et al., 2012). Haroon et al. (2002) identified a total of 92 species of fish and prawn from Sylhet-Mymensingh sub-basins. Joadder (2008) found a total of 76 fish species belonging to 76 genera, 26 families and 1 species of prawn from the Kumaribeel, under Rajshahi district. The present findings are less in number compared to the above mentioned findings.

### CONCLUSION

Monthly variations occurred in total abundance and diversity of the fish species assemblage of the Konoskhaihaor. Tit punti (P. ticto) was found as most dominant fish species in the Konoskhaihaor contributing 18.4% of the total biomass. Fish catching percentage also indicates the minimum relative abundance of species in the river. As only 37 species are identified from the study area, so the proper steps should have to take for the protection and conservation of these valuable fisheries resources. Restriction on fishing prior to breeding season, controlled discharge of domestic wastes, banning the use of illegal fishing gears in fishing, establishment of fish sanctuary etc. can done for protection of fisheries biodiversity.

### REFERENCES

- AHMED, K.K.U., HASAN, K.R., AHAMED, S.U., AHMED, T. AND MUSTAFA, G. 2004.
  Ecology of ShaklaBeel (Brahmanbaria), Bangladesh. Bangladesh Fisheries Research Institute, Riverine station, Chandpur 3602, Bangladesh. Bangladesh Journal of Fisheries., 9: 101-110.
- ALAM, M.K. 2004. Wave attack in Haor areas of Bangladesh and cement concrete blocks as structural revetment material; Progress in Structural Engineering, Mechanics and Computation: *Proceedings*, 325p.
- ALAM, M.S. AND HOSSAIN, M.S. 2007."Haor". Banglapedia.Asiatic Society of Bangladesh.

- ALOM, A.B.M.S., CHOWDHURY, M.S.M. AND SOBHAN, I. 2012. Biodiversity of *Tanguarhaor*: A Ramsar Site of Bangladesh Volume-I: Wildlife, IUCN Bangladesh, Dhaka, Bangladesh, 234p.
- AZHER, S. A., KHANOM, F., DEWAN,S., WAHAB, M. A. AND HABIB,M. A. B. 2007. Impacts of fish sanctuaries on macrobenthic organisms in a haor river, the Mohisherkandi Boranpur, Kishoregonj. *Bangladesh Journal of Fish*, **30**: 11-22.
- BELALUZZAMAN, A.M. 1995. Ecology of the inertidal macro benthic fauna in Cox's Bazaar coastal area, Bangladesh. M.Sc. Thesis, Institute of Marine Sciences, University of Chittagong, Bangladesh, pp. 53-55.
- BENNETT, D.S., SCOTT, D.D., KARIM,A., SOBHAN, I., KHAN, A. AND RASHID, S.M.A. 2007. Interpretive Description Of The Region's Wetlands, Wetland Resources Specialist Study, Northeast Regional Water Management Plan, Bangladesh Flood Action Plan 6, Bangladesh Water Development Board, 1995.
- BILIGRAMI, K.S. 1988. Biological monitoring of rivers, problems and prospect in India. Aquatic Ecotoxicology, pp. 245– 250.
- BIO-ECOLOGICAL ZONES OF BANGLADESH. 2002. International Union for Conservation of Nature and Natural Resources, Bangladesh Country Office, 31p.
- CLARKE AND WARWICK. 1994. Change in Marine Communities: An Approach to Statistical Analysis and Interpretation. Natural Environment Research Council, UK, 144p. .
- DOF, (DEPARTMENT OF FISHERIES). 2014. JatioMotshow Soptaho Sankalan, Department of Fisheries. Ministry of Fisheries and Livestock, Dhaka, Bangladesh, 73p.
- FAO, (FOOD AND AGRICULTURAL ORGANISATION). 2014. Fisheries and Aquaculture Report: Workshop on The State of World Fisheries and Aquaculture Opportunities and challenges.
- GALIB, S.M., SAMAD, M.A., MOHSIN, A.B.M., FLOWRA, F.A. AND ALAM, M.T. 2009. Present Status of Fishes in the Chalan Beel- the Largest Beel (Wetland) of

Bangladesh. International Journal of Animal and Fisheries Science 2(3): 214-218.

- GOVERNMENT LAND OFFICE. 2002. Government Land Office, Dowarabazar, Sunamganj, Bangladesh.
- HAROON, A.K.Y., HALDER,G.C., RAHMAN,S.C., RAZZAQUE,M.A., ALAM, M. AND AMIN,N.S.M. 2002. SylhetMymensingh Basin Fish Stock Assignment.FinalReport.Bangladesh Fisheries Research Institute (BFRI) Riverine Station, Chandpur, Bangladesh, 81p.
- HOSSAIN, M.A., MIAN, S., AKTER, M., RABBY, A.F., MARINE, S.S., RAHMAN, M.A., IQBAL, M.M., ISLAM, M.J., HASSAN, M.M., HOSSAIN, M.M. 2015. Ovarian Biology of Spotted Snakehead (*Channapunctatus*) from Natural wetlands of Sylhet, Bangladesh. *Annals* of Veterinary and Animal Science, **2(3)**: 64-76.

http://naturepub.org/archive/avas/v2/i3/A VAS-2(3)-4.pdf

- IMTEAZZAMAN, A.M. AND GALIB, S.M. 2013. Fish Fauna of HaltiBeel, Bangladesh. International Journal of Current Research, 5(1): 287-290.
- ISLAM, M.M., 2005. Catch composition of Set Bag Net fishery with emphasis on the population dynamics of two commercial important fish species from Chittagong Coastal waters in the Bay of Bengal. M .Sc. Thesis, Institute of Marine Sciences, University of Chittagong, Bangladesh, pp. 67-71.
- ISLAM. 2001. Aquaculture. Bangla Academy. Dhaka. 351p.
- IUCN, BANGLADESH. 2000. Red book of threatened fishes of Bangladesh, International Union for Conservation of Nature (IUCN)- *The world conservation union*, pp. 12-116.
- JOADDER, M.A.R. 2008. Ecology of *Kumaribeel*(Rajshahi). Northern part of Bangladesh. Third Biennial Fisheries Conference and Research Fair 2008, Bangladesh Fisheries Reasearch Institute (BFRI), 94p.
- KHAN, M.A.R., MIAH, M.I., HOSSAIN, M.B., BEGUM, A. AND MINAR, M.H. 2013. Fish biodiversity and livelihood status of fishing community of Tista river, Bangladesh. *Global Veterinary*,**10:** 417-423.

- LAGLER, K.F., BARDACH J.E. AND MILLER, R.R. 1976. *Icthyology*; John Welley and sons incorporated, New York, pp. 115-117.
- MARGALEF, R. 1968. Perspectives in Ecological Theory. Chicago: University of Chicago PRESS.
- MOHSIN, A.B.M. AND HAQUE, M.E. 2009. Diversity of Fishes of Mahananda River at Chapai Nawabganj District. *Research Journal of Biological Science*, 4(7):828-831.
- MUKHERJEE, M., PRAHARAJ A. AND DAS, S. 2002. Conservation of endangered fish stocks through artificial propagation and larval rearing technique in West Bengal, India. *Aquaculture Asia*, **7**(2): 8-11.
- NAIR, N. B., ARUNACHALAM, M., NAIR, M.K.C. AND SURYANARAYANAN, H. 1989. Seasonal variation and species diversity of fishes in the Neyyarriver of the Western Ghats. *Tropical Ecology*, **30**(1): 69-74.

- PEARSON AND MUSUMMUDDIN. 1968. A practical handbook of Seawater analysis, pp. 167-311.
- PIELOU, E.C. 1966. The Measurement of Diversity in Different Types of Biological Collections. *Journal of Theoretical Biology*, **13:** 131-144.
- RIXON, C.A.M., DUGGAN, I.C., BERGERON, N.M.N., RICCIARDI, A. AND MACISAAC, H. 2005. Invasion risks posed by the aquarium trade and live fish markets on the Laurentian Great Lakes. *Biodiversity Conservation*, **14**: 1365–1381.
- SHANNON, C.E., AND WEAVER W.J. 1949. The Mathematical Theory of Communication. University of Illinois Press, Urbana, 117p.
- WARNE, M.S. 2005. UNOPS Consultant. Hakalukihaor Conservation Management Plan, Coastal and wetlands biodiversity management projects BDG/99/G31, 50p.